## Promoting System of Rice Intensification (SRI) in India: Experience of Sir Dorabji Tata Trust

#### **Biswanath Sinha**

Sir Dorabji Tata Trust and Allied Trusts Bombay House, 24 Homi Mody Street Fort, Mumbai-400001

www.dorabjitatatrust.org -- www.tatatrusts.org

# Introduction on SDTT

- The Sir Dorabji Tata Trust was established in 1932 by Sir Dorabji Tata with a vision for the advancement of the country.
- It is one of the oldest, nonsectarian philanthropic organizations in India.
- Today, it is a leading Indian donor, sensitive and responsive to the fast-growing needs of a developing nation.



### **ALLIED TRUSTS**

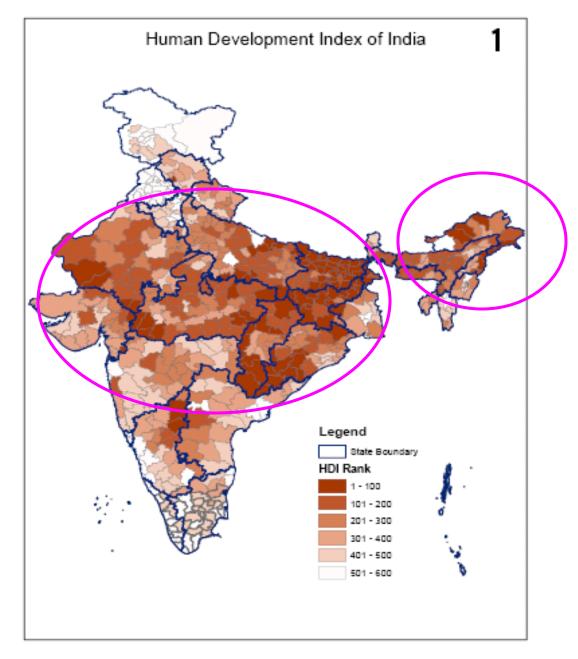
Among the trusts administered by the Sir Dorabji Tata Trust (SDTT), the following Trusts focus on overall developmental issues and on providing scholarships for higher education:

- Tata Social Welfare Trust
- R. D. Tata Trust
- Tata Education Trust
- J. R. D. Tata Trust
- J. R. D. Tata and Thelma J. Tata Trust
- Jamsetji Tata Trust
- J. N. Tata Endowment

# Portfolios for SDTT

- Management of Natural Resources and Rural Livelihoods
- Urban Livelihood
- Education
- Health
- Civil Society, Governance, and Human Rights
- Media, Art and Culture

Map of Human Development Index (HDI) created by SDTT in 2007

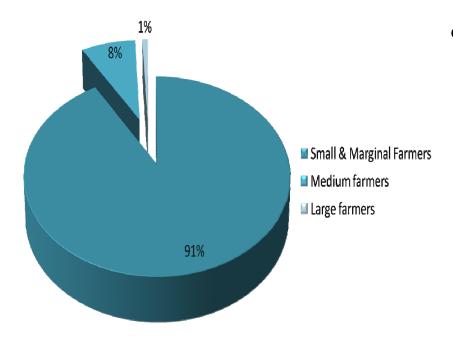


- Under Management of Natural Resources and Rural Livelihoods, the Trusts has identified <u>Food</u> <u>Security for Small and Marginal Landholders</u> as a focus area for 2007-2012.
- The System of Rice Intensification (SRI) which was supported by the Trust since 2006 with grants to 5 agencies in eastern India was taken up as one of the programmatic themes.
- A dedicated program on SRI promotion was taken up from January 2008 with an allocation of Rs 10.94 crore (\$2.28 million) spread over three years.

# Strategy adopted by the Trust

- Giving emphasis on reaching out to small and marginal farmers in mainly rainfed areas.
- Policy advocacy at state level so as to facilitate mainstreaming SRI
- Engaging with policy makers nationally
- Facilitating interaction among different players, e.g. supporting learning alliances
- Promoting innovation within SRI

# Strategy I



 Reaching out to more smaller farmers: data here are based on 1,815 farmers in Orissa projects – almost the same pattern is seen in the other 7 project states

# Strategy II

 Human resources development for SRI: More than 300
Master Trainers have been trained who in are training other farmers





## Strategy III



#### Awareness building and reaching out to farmers

# Strategy IV: Ensuring cross-learning among practitioners and SRI advocacy



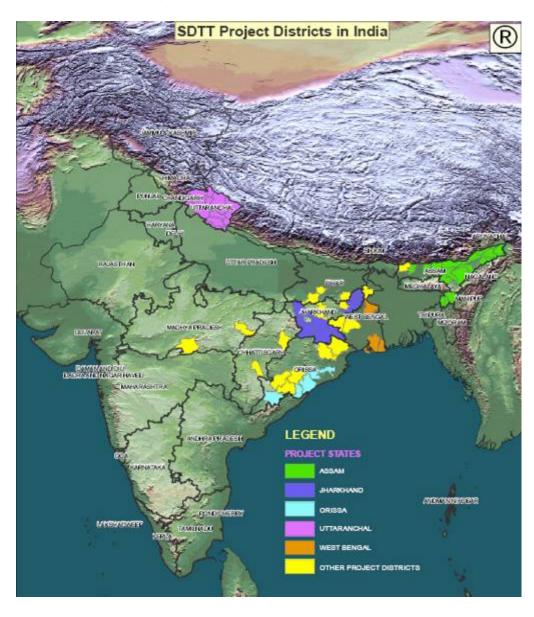
# Strategy V

- Promoting innovation within SRI,
  e.g. application to other crops

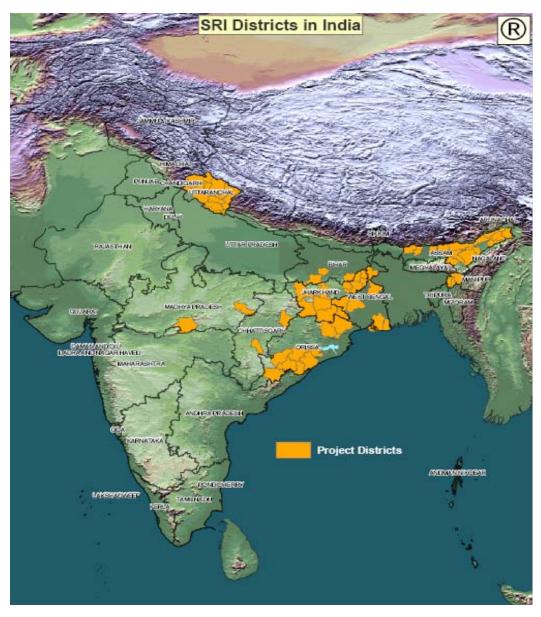
# Major Achievements

- The Trust is currently working with 107 partners in Uttarakhand, Assam, Bihar, West Bengal, Jharkhand, Orissa, Chhattisgarh, and Madhya Pradesh, covering 76 districts
- SRI promotion with 30,198 farmers covering an area of 6635 acres during *kharif* season 2008
- Mainstreaming SRI in Orissa, Uttarakhand and Assam, where the Governments are supporting
- The Trust runs an e-group which already has 250 members with 731 messages exchanged between October 2007 to September 2008
- Hundreds of trainers and farmers have been capacitated to act as local cadres to spread SRI

#### **SDTT Project Districts in India**

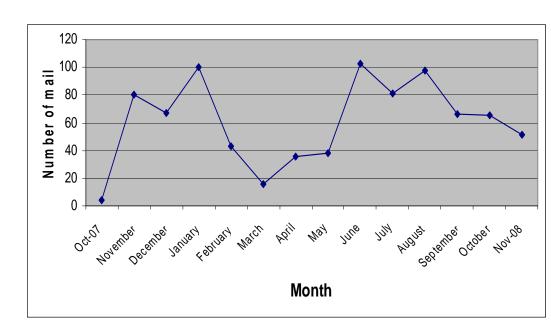


#### SRI Districts in India




## Starting an SRI e-group: sriindia@googlegroups.com

- The Trust initiated an e-group dedicated for sharing SRIrelated issues October 2007
- The group has 269 members as of 1<sup>st</sup> December, 2008.
- A total of 848 mails were exchanged during October 07-November 08.




#### Some results of SRI projects -Jharkhand





#### Some results of SRI projects-Jharkhand



JINT - 202 SEE- THOLE ह्यान- हाइविड मान - सिक्की नाहिः मरम्परागत विहि राजेन्द्र जिह S.R.I

#### **Crop-Cutting Results of 2008 - Uttarakhand**

Districts	No. of tillers/ plant (Avg.)		Average Plant Height (cm.)		Average Panicle length (cm)		Average no. of grains/ panicle		Average grain yield (Q/Ha)		Average straw yield (Q/Ha)	
	Con.	SRI	Con.	SRI	Con.	SRI	Con.	SRI	Con.	SRI	Con	SRI
Nainital	8	27	114	123	23	24	144	154	25	41	90	200
U.S. Nagar	8	26	89	108	23	26	126	171	65	90	144	176
Bageshwar	7	14	98	133	13	21	65	194	38	71	273	400
Almora	6	16	68	110	20	23	68	110	36	73	176	200
Pithoragarh	17	42	76	108	15	20	87	148	38	67	130	150
Champawat	5	12	101	135	16	22	69	192	36	63	126	194
Kumaon	9	23	91	120	18	23	93	162	40	68	157	220
T. Garhwal	5	9	143	170	18	21	132	237	46	72	300	400
P. Garhwal	4	21	62	94	14	20	92	175	23	43	55	72
Dehra Doon	5	12	137	146	18	25	118	288	38	100	100	300
Haridwar	9	28	98	109	23	27	130	166	37	65	135	195
R. Prayag	7	16	128	160	16	20	55	140	42	80	100	120
Chamoli	8	21	76	95	19	24	95	177	51	75	210	260
Uttarkashi	6	23	92	100	16	25	54	124	40	68	100	160
Garhwal	6	19	105	125	18	23	97	187	40	72	143	215

Average Increase in Grain Yield = 76 %, in Straw Yield = 46 %

#### SRI Yield Reports from 5 NGOs in Assam-Kharif 2008

Name of NGO	Previous Yield with Non-SRI (Q/Acre)	Tillers per Hill with SRI (Ave.)	Effective Tillers with SRI	Ave. Yield with SRI (Q/Acre)	Grains per Panicle (Ave.)			
RVC	15	85 55		34.43	390			
Manure = Cow dung , Irrigation = Rainfed, Variety = Nilanjana & Ranjit								
ABITA GKUP	12	56 42		24.62	303			
Manure = Cow dung & Bio-fertilizer, Irrigation = Rainfed, Variety = Ranjit								
Discovery Club	10	55	40	22.16	280			
Manure = 25 % Chem. Fertilizer, Irrigation = Rainfed, V= Sarna Mahsuri								
Manav Shakti Jagaran	12	44	37	22.06	297			
Manure = Cow dung & Bio Fertilizer, Irrigation = Dong, V= Ranjit								
SRDC	12	47	38	21.67	310			
Manure = Nil, Irrigation = Rainfed, V= Ranjit								

# Comparative analysis of the promotion in Godda's field (Jharkhand)

					Conventional					
Sl. no	Farmers name	Village	Seed variety	No. of tillers	No. of pannicles		No of grains	No. of	No. of	No. of grains
					Fertile tillers	Unfertile tiller		tillers	pani- cles	
1	Babula soren	Bada sinni	Lal	33	24	9	245	15	7	105
2	Jeevan soren	Bada sinni	Swarna	30	25	5	225	18	12	125
3	Marangmay hurmu	Bada sinni	Swarna	20	12	8	280	15	13	108
4	Munsi hansda	Telo	Swarna	30	22	4	260	17	14	125
5	Manika marandi	Telo	Swarna	20	18	2	280	18	15	130
6	Yugal madaya	Agaya		35	30	5	270	16	14	134
7	Hiragni murmu	Bada amarpur	Lal	25	20	5	197	18	15	105
8	Patwari marandi	Bada malbitha	sans	34	24	10	195	15	13	110
9	Parmeswar marandi	Dumaria	lal	35	30	5	196	16	14	80
10	Talamay murmu	Asanbon a	lal	31	25	6	205	20	15	105

# Major Concerns

- Weeders and markers need to be available
- Non-availability of total organic alternatives
- In the target areas, paddy cultivation is still dependent on rainfall, and many areas are vulnerable to floods (Assam, Orissa) or to drought (northern Jharkhand) or to landslides (Uttarakhand)
- Limited labour supply during peak period of demand for labour during transplantation

- Where to give more emphasis? Deepen SRI in the selected areas, or spread more thinly? Can some better estimates be made on unit cost?
- How do we ensure human resource development for SRI promotion?
- How collectively can we address the opportunities available outside this SDTT Program, e.g., under NFSM program, etc.

### **Future Plans**

- Address the issue of markers and weeders
- Address the issue of organic manure and soil nutrient supplementation
- Reach out to another 50,000 small and marginal farmers by next *kharif*
- Initiate SRI in 4 new states: Maharashtra, Manipur, Nagaland and Meghalaya
- Conduct soil nutrient studies in fields where SRI has been practiced for over 5 years

#### What to do in rainfed areas with SRI?

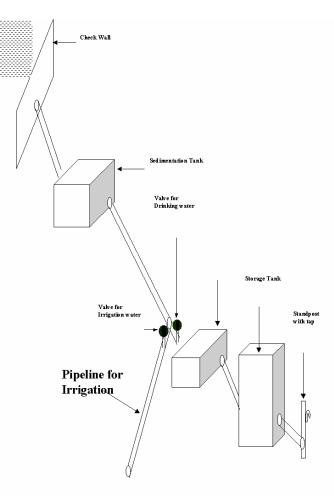
(Irrigation coverage in Project states)

State	Irrigation coverage (%)
West Bengal	25.9
Bihar (including Jharkhand)	40.4
Orissa	36.2
Uttarakhand	19
Madhya Pradesh (including Chhattisgarh)	23.6

#### Mounting a Program on Diversion-Based Irrigation (DBI)

 SDTT has initiated a program on DBI to complement SRI with allocation of Rs. 15 crore (150 million) over 3 years





# Various DBI systems on which intervention is suggested

- A. Schemes which tap **small mountainous streams** to irrigate up to 40 ha of land (including gravity-flow irrigation, *phads, pukhars, tar bandhs*, etc.)
- B. Schemes based on small rivers that can -- with or without intermediate storage -- irrigate larger areas that belong to a single village (small Ahar Pyne schemes, small Dongs, and small Guls)
- C. Schemes based on **rivers** with intermediate storage that can irrigate lands in several villages (large *Ahar Pyne* schemes or *Guls*). While most *Dongs* do not involve storage, larger *Dongs* may be included in this category.
- D. Small schemes which essentially divert **surface run-off water** in low rainfall areas for small-scale storage and subsequent use by marginal land holders (e.g., *Tankas* of Rajasthan)

# THANK YOU

#### Biswanath Sinha, SDTT